

PAD SITE OPPORTUNITY PERRIN BEITEL ROAD SAN ANTONIO, TEXAS

LOCATION: The property is located at 11714 Perrin Beitel Road, just south of

Thousand Oaks Drive and north of Naco Perrin Blvd.

SIZE: 2.172 +/- Acres (Vacant Land)

FRONTAGE: Approximately 450 feet on Perrin Beitel Road

UTILITIES: Electricity: City Public Service

Sewer: San Antonio Water System (SAWS)

Water: San Antonio Water System (SAWS)

Gas: City Public Service

 $Prospective\ buyers\ should\ retain\ an\ independent\ engineer\ to\ verify\ the\ location,$

accessibility and capacity of all utilities.

ZONING: The property is zoned C-2 in the City of San Antonio.

Prospective buyers should verify the zoning and permitted uses for this property

with the appropriate governing authority.

FLOOD PLAIN: LOMR is in process for a portion of the property in the floodplain.

It should be completed by the end of 2022.

TOPOGRAPHY: The site has a gentle slope. Drainage is to the southwest. See Site

Plan.

EASEMENTS: Utility easements are on the property.

DEED

RESTRICTIONS: None of record.



TRAFFIC COUNT: Texas Department of Transportation 2022 maps indicate 18,489

vehicles per day on Perrin Beitel, just south of the property.

DEMOGRAPHICS:

	1-mile	3-mile	5-mile
Population 2023 Estimate:	11,249	99,225	269,230
5 Year Projection:	10,838	99,734	273,862
Average Household Income:	\$58,872	\$78,539	\$89,143

Source: U.S. Bureau of the Census, 2020 Census of Population and Housing. ESRI forecasts for 2023 and 2028.

AREA

DEVELOPMENT: The property is completely surrounded by commercial and

residential development which includes HEB, Wal-Mart,

McDonalds, and many more.

INVESTMENT: \$17.00 per square foot; \$1,608,409.44

COMMENTS:

Excellent visibility and access

Prime commercial location on a major thoroughfare in

northeast San Antonio

☐ Improvements have been removed.

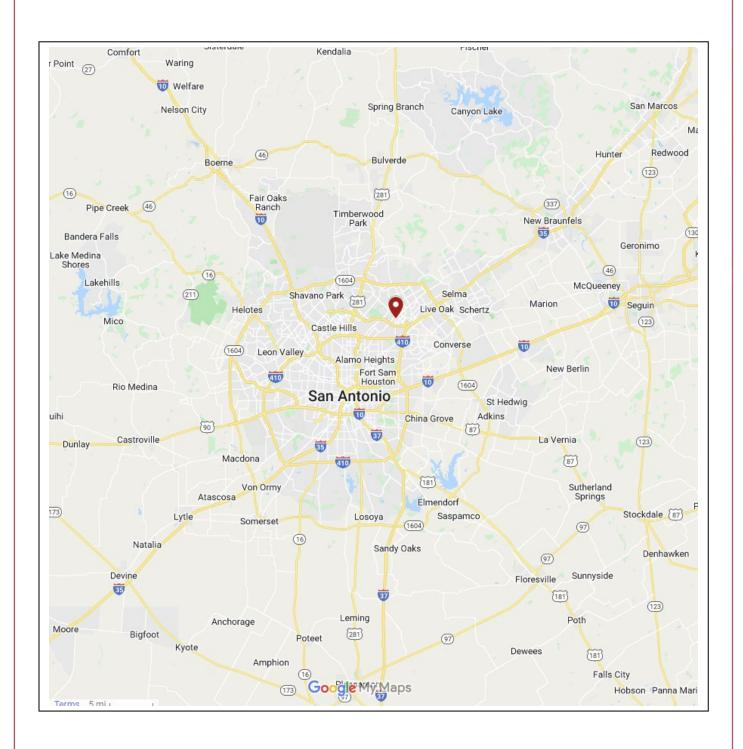
FOR INFORMATION CONTACT: ELDON ROALSON, CCIM or MATT HOWARD

Phone: (210) 496-5800 • Fax: (210) 496-5809 • Email: <u>eldon@roalson.com</u> / <u>mhoward@roalson.com</u>

www.roalson.com



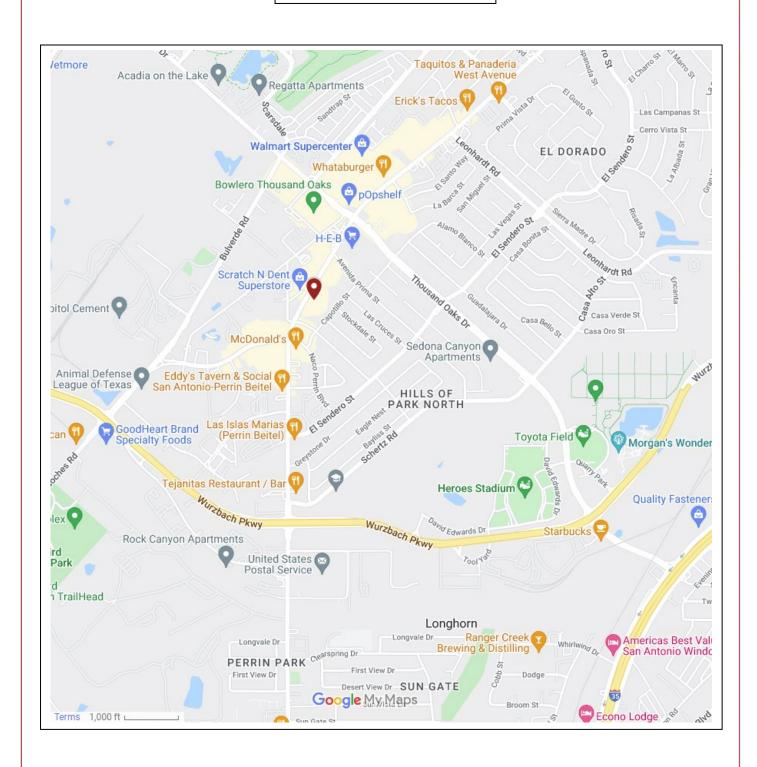
Location Map



This information is furnished by Roalson Interests, Inc. a Texas licensed real estate broker. All information furnished regarding this property is from sources deemed reliable, however, no independent investigation of these sources and no warranty or representation is made or implied as to the accuracy or completeness thereof and same is submitted subject to errors, omissions, change of price or other conditions, prior sale, lease or withdrawal, from market without notice.



Area Map



This information is furnished by Roalson Interests, Inc. a Texas licensed real estate broker. All information furnished regarding this property is from sources deemed reliable, however, no independent investigation of these sources and no warranty or representation is made or implied as to the accuracy or completeness thereof and same is submitted subject to errors, omissions, change of price or other conditions, prior sale, lease or withdrawal, from market without notice.



Aerial Map

Texas, AC +/-



Boundary

Matt Howard mhoward@roalson.com





Aerial Map

Texas, AC +/-





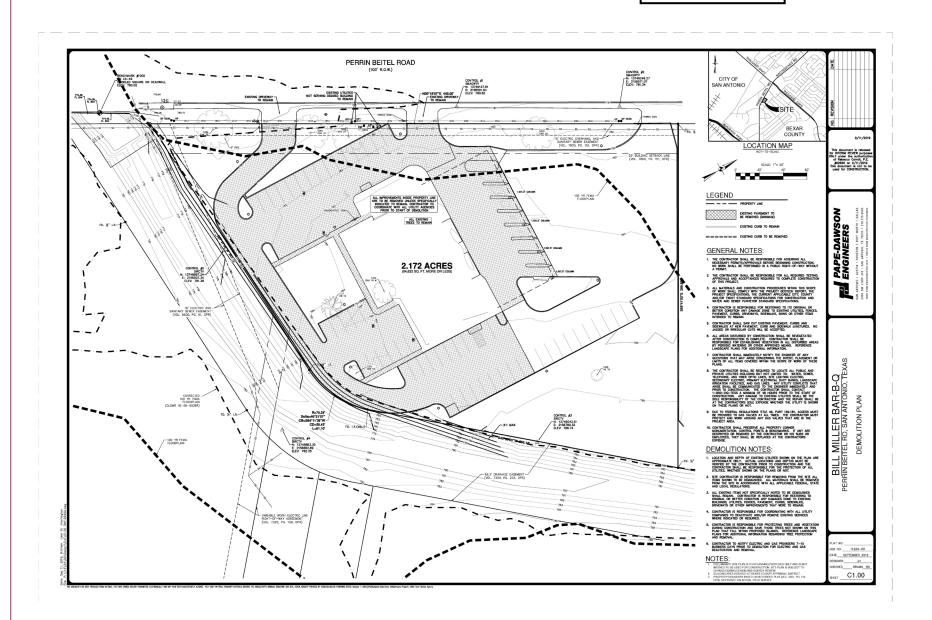
Boundary

Matt Howard mhoward@roalson.com





Site Plan



This information is furnished by Roalson Interests, Inc. a Texas licensed real estate broker. All information furnished regarding this property is from sources deemed reliable, however, no independent investigation of these sources and no warranty or representation is made or implied as to the accuracy or completeness thereof and same is submitted subject to errors, omissions, change of price or other conditions, prior sale, lease or withdrawal, from market without notice.



DEMOGRAPHIC OVERVIEW

August 15, 2023

11714 PERRIN BEITEL ROAD, SAN ANTONIO, TX

	1.0 Miles:	3.0 Miles:	5.0 Miles:
Population			
2020 Census	11,546	98,894	266,124
2023 Estimate	11,249	99,225	269,230
5 Year Projection	10,838	99,734	273,862
Households			
2020 Census	5,171	40,150	105,545
2023 Estimate	5,083	40,544	107,826
5 Year Projection	4,977	41,318	111,141
2023 Population by Race			
White	42.6%	47.4%	48.4%
Black	12.5%	10.6%	10.6%
Asian or Pacific Islander	2.0%	2.8%	3.7%
American Indian	1.4%	1.1%	1.1%
2023 Population by Ethnicity			
Hispanic Origin	57.6%	50.3%	47.8%
2023 Total Housing Units			
Owner-Occupied	1,693	22,306	63,506
Renter-Occupied	3,390	18,238	44,320
Average Household Size	2.21	2.44	2.48
2023 Household Income			
Income \$ 0 - \$15,000	8.1%	8.7%	7.8%
Income \$ 15,000 - \$24,999	12.9%	9.2%	7.8%
Income \$ 25,000 - \$34,999	17.5%	9.5%	8.3%
Income \$ 35,000 - \$49,999	15.8%	13.4%	13.0%
Income \$ 50,000 - \$74,999	23.8%	21.9%	21.1%
Income \$ 75,000 - \$99,999	11.7%	13.4%	13.5%
Income \$ 100,000 - \$149,999	8.1%	21.9%	16.2%
Income \$ 150,000 - \$199,999	0.6%	4.8%	6.7%
Income \$200,000 +	1.6%	3.8%	5.6%
Average Household Income	\$58,872	\$78,539	\$89,143
Median Household Income	\$44,872	\$57,915	\$63,154
Per Capita Income	\$26,008	\$32,098	\$35,606

Source: U.S. Bureau of the Census, 2010 Census of Population and Housing. ESRI forecasts for 2023 and 2028.

PROPERTY DISCLOSURE STATEMENT

As to the subject property, Roalson Interests, Inc. ("Broker") makes no warranties, representations or guarantees regarding the structural integrity, soundness or suitability, for any purpose, of any improvements which may be located on the property. Furthermore, Broker makes no warranties, representations or guarantees regarding any prior uses of the property or the nature and condition of the property, including, without limitation, (1) the water, soil and geology and the existence of any environmental hazards or conditions thereon (including, but not limited to, the presence of underground storage tanks, asbestos, radon, contaminated soil or hazardous substances), or the property's compliance with any applicable laws rules or regulations regarding such substances; and (2) the compliance of the property or its operation (past, present or future) with any building codes, laws, ordinances or regulations of any government or other body.

Broker does not have the technical expertise to either determine whether any improvements are in compliance with ADA requirements or to advise a principal on the requirements of the ADA. You are advised to contact an attorney, contractor, architect, engineer or other qualified professional of your own choosing to determine to what degree, if at all, ADA impacts the subject property.

Regarding the above items, any potential PURCHASER will rely solely on its own investigation of the property. Any information provided or to be provided, with respect to the property by Broker was obtained from sources deemed reliable but is in no way warranted or guaranteed by Broker. Broker has not made any independent investigation or verification of such information, and does not make any representations as to the accuracy or completeness of such information.

BROKER: ROALSON INTERESTS, INC. BUILDING 2, SUITE 206 2338 NORTH LOOP 1604 SAN ANTONIO, TEXAS 78248



Information About Brokerage Services

Texas law requires all real estate licensees to give the following information about brokerage services to prospective buyers, tenants, sellers and landlords.

TYPES OF REAL ESTATE LICENSE HOLDERS:

- A BROKER is responsible for all brokerage activities, including acts performed by sales agents sponsored by the broker.
- A SALES AGENT must be sponsored by a broker and works with clients on behalf of the broker.

A BROKER'S MINIMUM DUTIES REQUIRED BY LAW (A client is the person or party that the broker represents):

- Put the interests of the client above all others, including the broker's own interests;
- Inform the client of any material information about the property or transaction received by the broker;
- Answer the client's questions and present any offer to or counter-offer from the client; and
- Treat all parties to a real estate transaction honestly and fairly.

A LICENSE HOLDER CAN REPRESENT A PARTY IN A REAL ESTATE TRANSACTION:

AS AGENT FOR OWNER (SELLER/LANDLORD): The broker becomes the property owner's agent through an agreement with the owner, usually in a written listing to sell or property management agreement. An owner's agent must perform the broker's minimum duties above and must inform the owner of any material information about the property or transaction known by the agent, including information disclosed to the agent or subagent by the buyer or buyer's agent.

AS AGENT FOR BUYER/TENANT: The broker becomes the buyer/tenant's agent by agreeing to represent the buyer, usually through a written representation agreement. A buyer's agent must perform the broker's minimum duties above and must inform the buyer of any material information about the property or transaction known by the agent, including information disclosed to the agent by the seller or seller's agent.

AS AGENT FOR BOTH - INTERMEDIARY: To act as an intermediary between the parties the broker must first obtain the written agreement of each party to the transaction. The written agreement must state who will pay the broker and, in conspicuous bold or underlined print, set forth the broker's obligations as an intermediary. A broker who acts as an intermediary:

- Must treat all parties to the transaction impartially and fairly;
- May, with the parties' written consent, appoint a different license holder associated with the broker to each party (owner and buyer) to communicate with, provide opinions and advice to, and carry out the instructions of each party to the transaction.
- Must not, unless specifically authorized in writing to do so by the party, disclose:
 - that the owner will accept a price less than the written asking price;
 - that the buyer/tenant will pay a price greater than the price submitted in a written offer; and
 - any coincidental information or any other information that a party specifically instructs the broker in writing not to disclose, unless required to do so by law.

AS SUBAGENT: A license holder acts as a subagent when aiding a buyer in a transaction without an agreement to represent the buyer. A subagent can assist the buyer but does not represent the buyer and must place the interests of the owner first.

TO AVOID DISPUTES, ALL AGREEMENTS BETWEEN YOU AND A BROKER SHOULD BE IN WRITING AND CLEARLY ESTABLISH:

- The broker's duties and responsibilities to you, and your obligations under the representation agreement.
- Who will pay the broker for services provided to you, when payment will be made and how the payment will be calculated.

LICENSE HOLDER CONTACT INFORMATION: This notice is being provided for information purposes. It does not create an obligation for you to use the broker's services. Please acknowledge receipt of this notice below and retain a copy for your records.

Roalson Interests, Inc.	0338503		(210)496-5800
Licensed Broker /Broker Firm Name or	License No.	Email	Phone
Primary Assumed Business Name			
Designated Broker of Firm	License No.	 Email	Phone
Eldon Roalson	214067	eldon@roalson.com	(210)445-5858
Licensed Supervisor of Sales Agent/	License No.	Email	Phone
Associate			
Matthew Howard	603462	mhoward@roalson.com	(210)865-4411
Sales Agent/Associate's Name	License No.	Email	Phone
	Buyer/Tenant/Seller/Landlord Initials	Date	

Regulated by the Texas Real Estate Commission

Information available at www.trec.texas.gov